Colorado National Parks







BLACK CANYON NATIONAL PARK

MESA VERDE NATIONAL PARK

ROCKY MOUNTAIN NATIONAL PARK

 DENVER to ESTES PARK 2 hours 119 KM / 74 miles

• ESTES PARK to GRAND JUNCTION via Trail Ridge Road

5 hours 378 KM / 235 miles

GRAND JUNCTION to MONTROSE

1 hour 15 minutes 90 KM / 61 miles

MONTROSE to DURANGO

¹ 2 hours 30 minutes 192 KM / 119 miles

DURANGO to CORTEZ

• 1 hour 74 KM / 46 miles

CORTEZ to PAGOSA SPRINGS

2 hours151 KM / 94 miles

PAGOSA SPRINGS to ALAMOSA

1 hour 45 minutes 174 KM / 108 miles

ALAMOSA to COLORADO SPRINGS

2 hours 30 minutes

• 272 KM / 169 miles

COLORADO SPRINGS to DENVER

1 hour 15 minutes

• 113 KM / 70 miles



COME TO LIFE



For more information visit www.colorado.com

NOTES:

Colorado Hot Springs



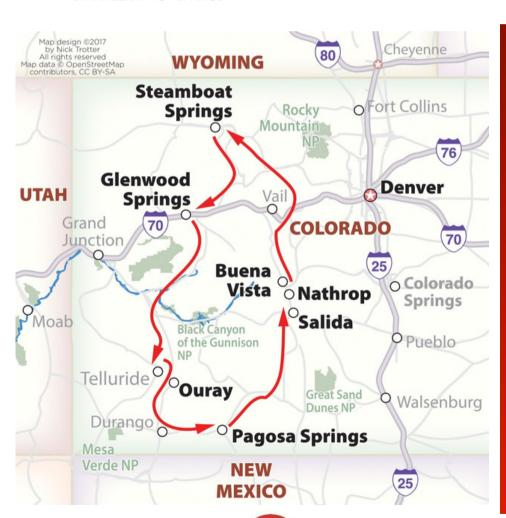




STRAMBERRY HOT SPRINGS

PAGOSA SPRINGS HOT SPRINGS

GLENWOOD HOT SPRINGS POOL



- DENVER to STEAMBOAT SPRINGS
 3 hours
 251 KM / 156 miles
 - STEAMBOAT SPRINGS to GLENWOOD
- SPRINGS
 2 hours 15 minutes
 183 KM / 114 miles
 GLENWOOD SPRINGS to OURAY
- 3 hours 15 minutes 283 KM / 176 miles
- **OURAY to PAGOSA SPRINGS**
- ¹ 2 hours 45 minutes 209 KM / 130 miles
 - PAGOSA SPRINGS to SALIDA
- 3 hours 225 KM / 140 miles
- SALIDA to DENVER
- 3 hours 229 KM / 142 miles

Itinerary Credit:
Colorado Historic Hot Springs Loop



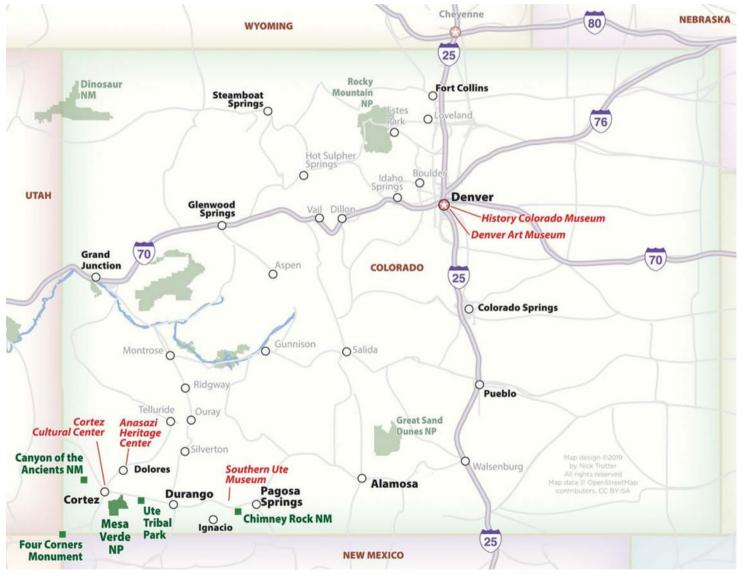
NOTES:

Native American Itinerary









COME TO LIFE

COLORADO

Colorado Adventure with Views

Denver, The Broadmoor & Telluride







DENVER UNION STATION

THE BROADMOOR

TELLURIDE



- DENVER to THE BROADMOOR
 1 hour 20 minutes
 122 km / 76 miles
- NOTE: Use the A-line from Denver International Airport to Downtown Denver
- THE BROADMOOR to TELLURIDE
- 5 hours 45 minutes 475 km / 295 miles
- DENVER to TELLURIDE
- 6 hours 15 minutes 590 km / 366miles
- Fly to Telluride from Denver International Airport



NOTES:

Beyond Ski Itinerary













Colorado Arts, Draughts & Vines







BREWERY IN FORT COLLINS

GRAND JUNCTION WINERY

LAKE LOVELAND



DENVER to FORT COLLINS
 1 hour 15 minutes
 105 KM / 65 miles

FORT COLLINS to LOVELAND

30 minutes 24 KM / 15 miles

Suggestion: LOVELAND to

HOTCHKISS

5 hours 15 minutes

462 KM /L A2K8E7 LmOVilEeLsA ND

Suggestion: LOVELAND to

BRECKENRIDGE

2 hours 15 minutes 205 km / 127 miles

 LOVELAND to GRAND JUNCTION 4 hours 45 minutes 467 KM / 290 miles

GRAND JUNCTION to DENVER

4 hours 391 KM / 243 miles



NOTES:

Colorado Luxury



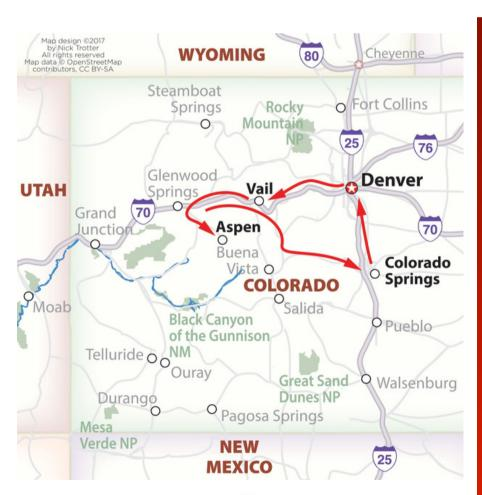




DENVER UNION STATION

AUTUMN IN ASPEN

GARDEN OF THE GODS,



- DENVER to VAIL
 1 hour 45 minutes
 156 KM / 97 miles
 - The Sebastian
 - •Hotel Talisa
- VAIL to ASPEN
- 2 hours 15 minutes 171 KM / 106 miles
- Hotel Jerome
- •Little Nell
- **ASPEN to COLORADO SPRINGS**
 - 3 hours 15 minutes 251 KM / 156 miles
 - •The Broadmoor
 - **COLORADO SPRINGS to DENVER**
- 1 hour 15 minutes 113 KM / 70 miles
 - •The Crawford
 - •The Maven



NOTES:

Colorado Urban & Ranch Itinerary







FORT COLLINS

COLORADO DUDE RANCH

DENVER UNION STATION



- DENVER to VAIL
 1 hour 39 minutes
 122 km / 76 miles
- VAIL to WINTER PARK
 1 hour 33 minutes
 133 km / 83 miles
- WINTER PARK to STEAMBOAT
 1 hour 58 minutes
 160 km / 99 miles
- STEAMBOAT to FORT COLLINS 3 hours 16 minutes 252 km / 157 miles
- FORT COLLINS to DENVER
 1 hour 11 minutes
 104 km / 65 miles

COME TO LIFE



NOTES:

Colorado Views & Brews







PEAK TO PEAK HIGHWAY, NEAR ESTES PARK

COLORADO NATIONAL MONUMENT, GRAND JUNCTION

BOULDER BEER COMPANY



- DENVER to FORT COLLINS
 1 hour 15 minutes
 103 KM / 64 miles
- FORT COLLINS to BOULDER
 1 hour 10 minutes
 92 KM / 57 miles
- BOULDER to BRECKENRIDGE via Nederland & Black Hawk
 hours 15 minutes
 155 KM / 96 miles
- BRECKENRIDGE to GRAND JUNCTION via Glenwood Springs 3 hours

292 KM / 182 miles

- GRAND JUNCTION to ASPEN via Paonia
- & McLure Pass 3 hours 15 minutes 252 KM / 157 miles

Suggested addition: Black Canyon of the Gunnison National Park -

add 1 hour 30 minutes drive time 111 KM / 69 miles

ASPEN-SNOWMASS to COLORADO

SPRINGS via Independence Pass 3 hours 45 minutes 251 KM / 156 miles

COLORADO SPRINGS to DENVER

INTERNATIONAL AIRPORT 1 hour 20 minutes 137 KM / 85 miles

COME TO LIFE CO

NOTES:

•Drive times may vary dependent on weather, construction and stops

For more information visit www.colorado.con

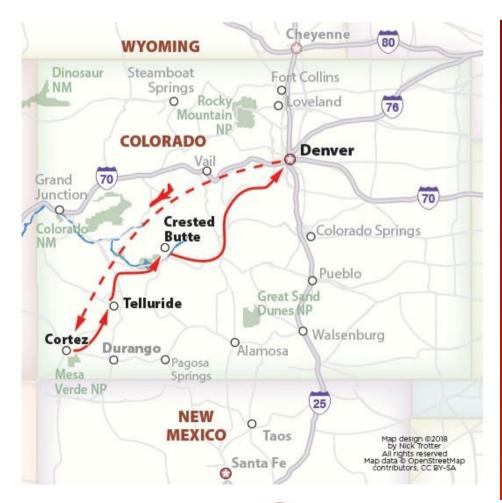
Southwest Colorado Itinerary







MESA VERDE TELLURIDE DENVER UNION STATION



- DENVER to CORTEZ Fly or Drive
- CORTEZ to TELLURIDE
 1 hour 34 minutes
 122 KM / 76 miles
- TELLURIDE to CRESTED BUTTE
 3 hours 7 minutes
 252 KM / 157 miles
- CRESTED BUTTE to DENVER4 hours 10 minutes366 KM / 228 miles
- SUGGESTIONS:
 - Stop in Ouray at the Hot Springs
 See Black Canyon of the Gunnison
 National Park

COME TO LIFE COLORADO

NOTES:

Colorado Motorcycle







LAST DOLLAR ROAD

ROCKY MOUNTAIN NATIONAL PARK

MILLION DOLLAR HIGHWAY



•DENVER to ESTES PARK 2 hours

119 KM / 74 miles

•ESTES PARK to WINTER PARK via Trail

Ridge Road

4 hours 15 minutes

301 KM / 187 miles

•WINTER PARK to SNOWMASS via Leadville

& Independence Pass

4 hours 10 minutes

293 KM / 182 miles

SNOWMASS to MONTROSE via Hotchkiss via

Black Canyon of the Gunnison National Park

3 hours

206 KM / 128 miles

•MONTROSE to DURANGO via Ourav &

Silverton

2 hours 35 minutes

172 KM / 107 miles

•DURANGOs to ALAMOSA via Pagosa Spring 3

hours

241 KM / 150 miles

•ALAMOSA to COLORADO SPRINGS via Great

Sand Dunes National Park and Salida

4 hours 35 minutes

372 KM / 231 miles

•COLORADO SPRINGS to DENVER

1 hour 15 minutes

113 KM / 70 miles



For more information visit www.colorado.com

NOTES:

Colorado Tale of Two Cities



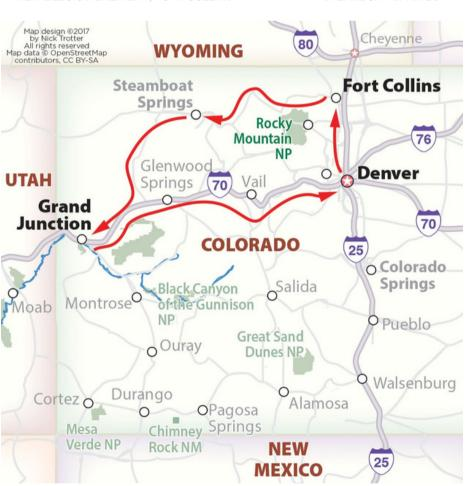




NEW BELGIUM BREWERY, FORT COLLINS

STEAMBOAT SPRINGS

GRAND JUNCTION WINERY



- DENVER to FORT COLLINS
 1 hour 15 minutes
 105 KM / 65 miles
- FORT COLLINS to STEAMBOAT
 SPRINGS
 3 hours 30 minutes
 253 KM / 157 miles
 STEAMBOAT SPRINGS to GRAND
- JUNCTION3 hours 30 minutes309 KM / 192 milesGRAND JUNCTION to DENVER
- , 4 hours 391 KM / 243 miles



NOTES:

Colorado Front Range



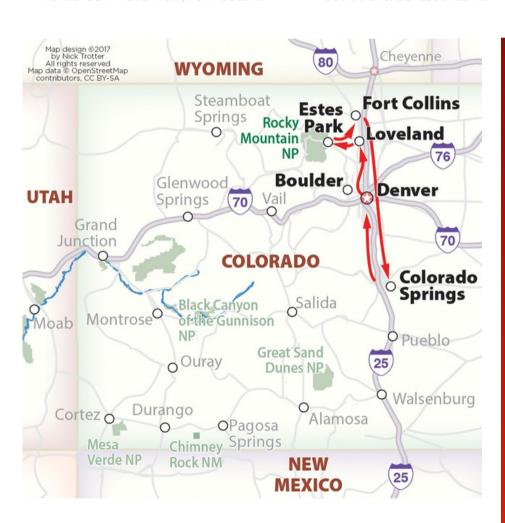




DEVIL'S BACKBONE, LOVELAND



GARDEN OF THE GODS COLORADO SPRINGS



- DENVER to LOVELAND 1 hour 84 KM / 52 miles
- LOVELAND to ESTES PARK
 Rocky Mountain National Park
 45 minutes
 48 KM / 30 miles
 ESTES PARK to FORT COLLINS
- 1 hour 15 minutes 68 KM / 42 miles

FORT COLLINS to COLORADO SPRINGS

2 hours 15 minutes 214 KM / 133 miles

COLORADO SPRINGS to BOULDER

1 hour 45 minutes 156 KM / 97 miles



NOTES:

Colorado Mountains & Mesas







ROYAL GORGE BRIDGE, CANON CITY

Glenwood

Springs

UTAH

Grand

Colorado

NM

Noab Montrose

Cortez

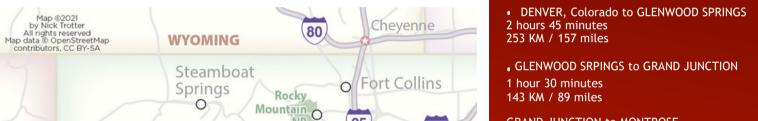
Mesa

Verde NP

Junction

DURANGO AT DUSK

TELLURIDE



Denver

76

70

O Colorado

Springs

Walsenburg

OPueblo

25

Cañon

Great Sand

Dunes NP

NEW

City

Wintero

Park

COLORADO

Salida

Black Canyon

○Telluride

Chimney

Rock NM

Durango

0

of the Gunnison

Vail

1 hour 15 minutes 90 KM / 61 miles

MONTROSE to TELLURIDE 1 hour 58 KM / 36 miles

GRAND JUNCTION to MONTROSE

TELLURIDE to CORTEZ 2 hours 30 minutes 192 KM / 119 miles

CORTEZ to DURANGO

1 hour

74 KM / 46 miles

Fly from DURANGO to DENVER 1 hour 15 minutes OTHER OPTION

DURANGO to CANON CITY 5 hours 414 KM / 257 miles

CANON CITY to DENVER 2 hours 15 minutes 185 KM / 115 miles

COME TO LIFE COLORADO

For more information visit www.colorado.com

NOTES:

Colorado Southern Circle



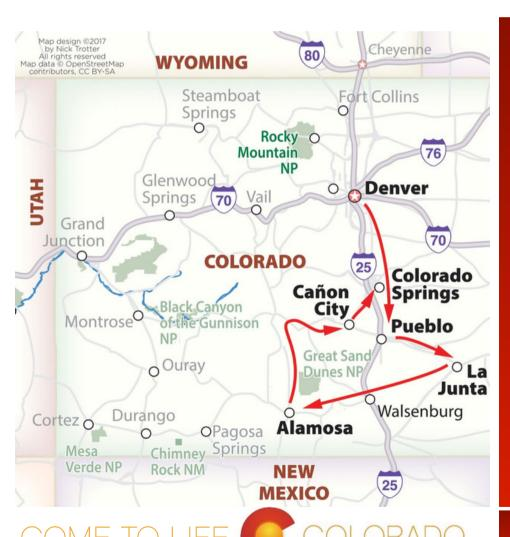




BENT'S OLD FORT, LA JUNTA

CHILI FESTIVAL, PUEBLO

ROYAL GORGE, CANON CITY



DENVER to PUEBLO
 1 hour 45 minutes
 183 KM / 114 miles

PUEBLO to LA JUNTA

- 2 hours 15 minutes 183 KM / 114 miles
- LA JUNTA to ALAMOSA 1 hour 15 minutes 109 KM / 68 miles
- ALAMOSA to CANON CITY
 2 hours 30 minutes
 224 KM / 139 miles
- CANON CITY to COLORADO SPRINGS1 hour72 KM / 45 miles
- COLORADO SPRINGS to DENVER
 1 hour 15 minutes
 113 KM / 170 miles

NOTES:

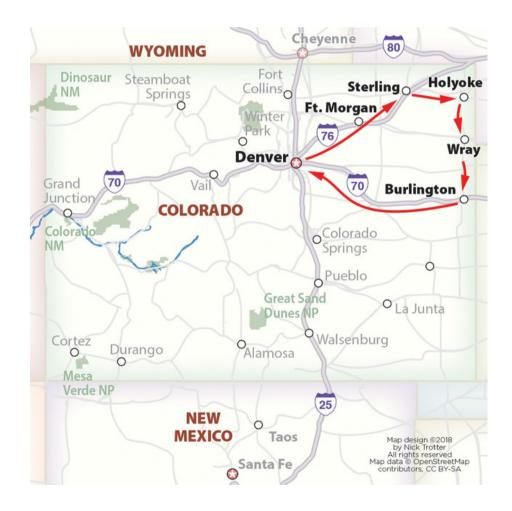
• Drive

Colorado Birding









- DENVER to STERLING 2 hours km /128 miles
- STERLING to HOLYOKE
- 1 hour 133 km / 50 miles
- **HOLYOKE** to WRAY
- 45 minutes 160 km / 36 miles
- WRAY to BURLINGTON
- 1 hour 252 km / 55 miles
- BURLINGTON TO DENVER
 2 hours 45 minutes
 104 km / 65 miles

NOTES:

- •Drive times may vary dependent on weather, construction and stops
- Please ask about lodging options





Colorado Eastern Plains









- DENVER to La Junta 3 hours 122 km / 175 miles
- LA JUNTA to EADS
- 1 hour 15 minutes 133 km / 77 miles
- **EADS to BURLINGTON**
- 1 hour 45 minutes 160 km / 93 miles
- BURLINGTON to STERLING
- 2 hours 45 minutes 252 km / 140 miles
- STERLING to JULESBERG
 - 1 hour 104 km / 60 miles
- JULESBERG to WRAY
 - 1 hour 15 minutes 104 km / 70 miles
- WRAY to FT. MORGAN 1
 - 1 hour 30 minutes 104 km / 90 miles
- FT. MORGAN to Denver
 - 1 hour 30 minutes 104 km / 90 miles

IOTEC.

- •Drive times may vary dependent on weather, construction and stops
- Please ask about lodging options

COME TO LIFE



For more information visit www colorado com